



Conservation Atlas

The mission of the Midpeninsula Regional Open Space District is to acquire and preserve a regional greenbelt of open space land in perpetuity, protect and restore the natural environment, and provide opportunities for ecologically sensitive public enjoyment and education.



Conservation Atlas



Russian Ridge Open Space Preserve by Greg Hughes

Table of Contents

- 4 Welcome to your Open Space!
- 6 About the Atlas
- 8 Vegetation
- 10 Streams
- 12 Watersheds
- 14 Rare Species
- 16 Habitat Connectivity
- 18 Conservation Value
- 20 Forest Management
- 22 Sudden Oak Death
- 24 Fire Ecology
- 26 Fire Threat
- 28 Potential Climate Change Refuges
- 30 Acknowledgments
- 31 Citations

Welcome to your Open Space!

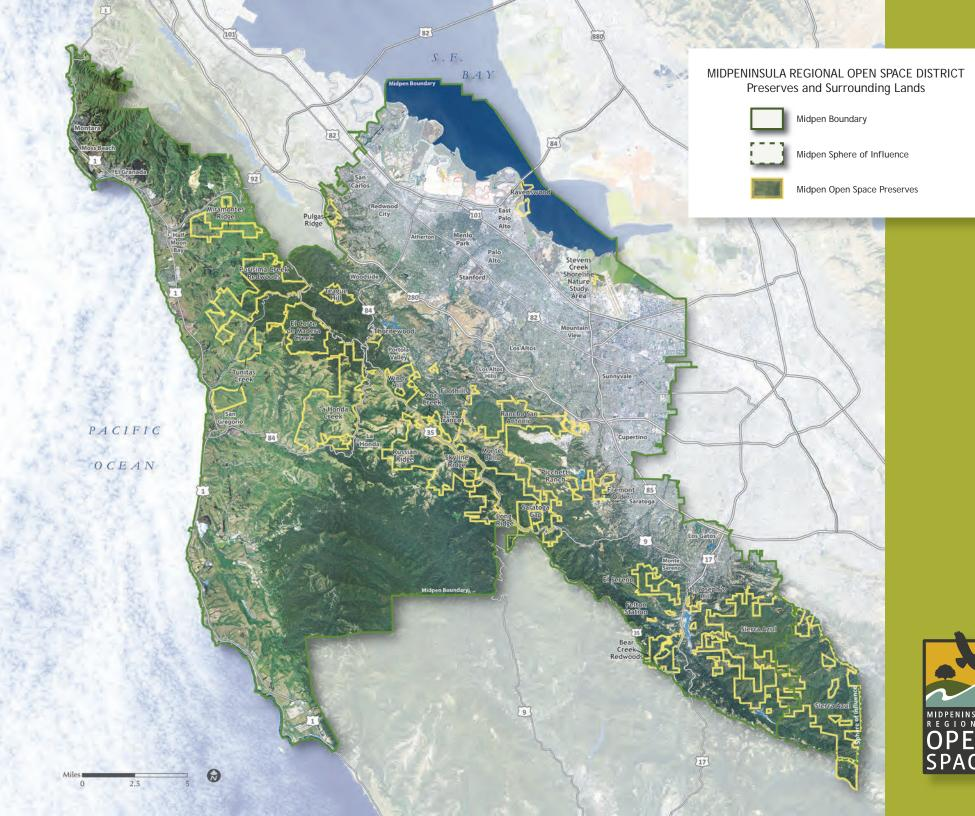


Photo above: Rancho San Antonio Open Space Preserve by Anrdrea Reid; Photo below: Purisima Creek Redwoods Open Space Preserve by J. Martin

The Midpeninsula Regional Open Space District (Midpen) is a regional greenbelt system near busy Silicon Valley in the San Francisco Bay Area. Founded in 1972, Midpen comprises over 60,000 acres of land in 26 open space preserves protected for public enjoyment, providing an open space network of diverse and unparalleled beauty in one of the country's most populated areas. Midpen preserves cover the spectrum from redwood forests and chaparral-covered hillsides to sensitive wetlands along the San Francisco Bay. Midpen provides over 220 miles of trails for hiking, mountain biking, nature study, dog walking, and more.

This region, along with most of California, has been named a world biodiversity hotspot by Conservation International due to the unusually high concentration of plant and animal species as well as the loss of over 70% of vegetation and the great risk of human impact to biodiversity.





About the Atlas



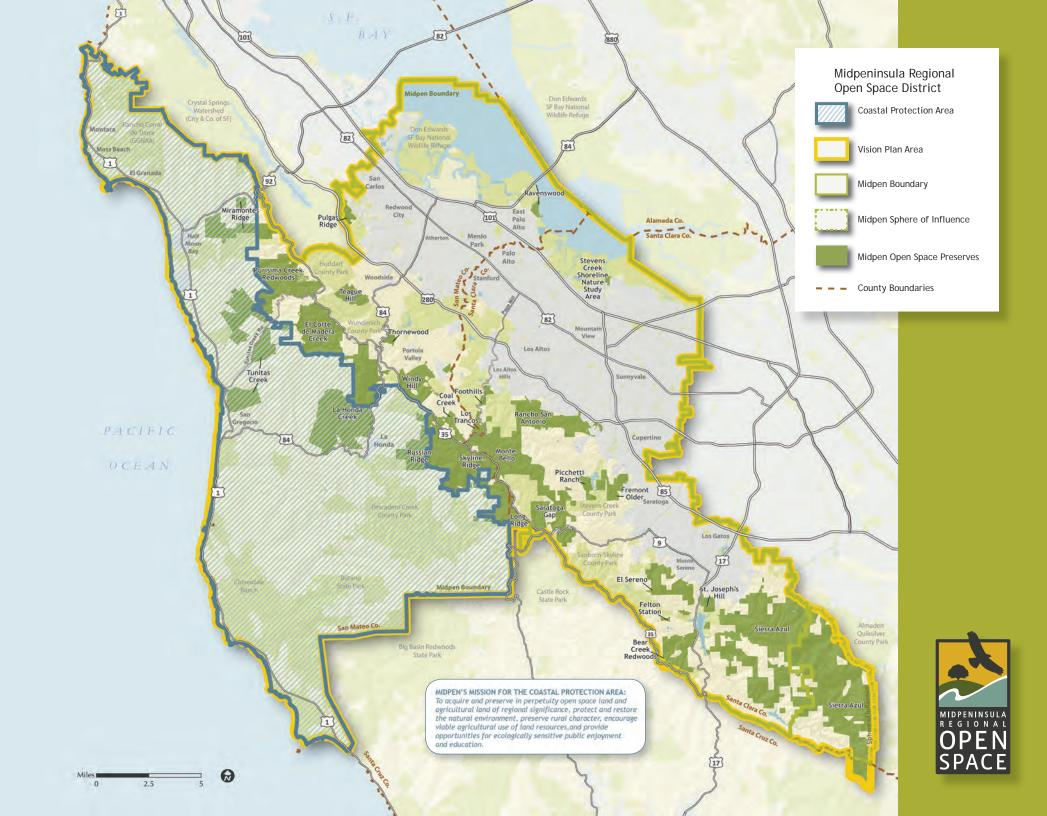
Photo above: Monte Bello Open Space Preserve by Jack Owicki; Photo below: Rancho San Antonio Open Space Preserve by Charles Tu

The Vision Plan Area supports tremendous natural resources, including old-growth redwood forests, streams with rare ocean-going fish, and habitats for species with large home ranges, such as mountain lions. The region features critical landscape linkages that are essential to maintaining connectivity within the Peninsula and between the Santa Cruz Mountains and adjacent mountain ranges. This interconnected landscape, along with the varied topography and abundant cooler, moister microclimates, will help the region's species and ecosystems be resilient to a future hotter, and likely drier, climate.

This Conservation Atlas contains maps that illustrate many of the resources, conservation values, and opportunities identified in the planning and analysis assessments conducted for the Vision Plan. Developed using spatial data from Midpen and its conservation partners, as well as other publicly-available information, each map features text explaining the information illustrated and how it was used to inform the Vision Plan. The Atlas also serves as a resource for land protection and stewardship coordination across the Vision Plan Area.

The Vision Plan Area is the 371,000-acre area that comprises the Midpen jurisdiction, sphere of influence, and open space preserves





Vegetation

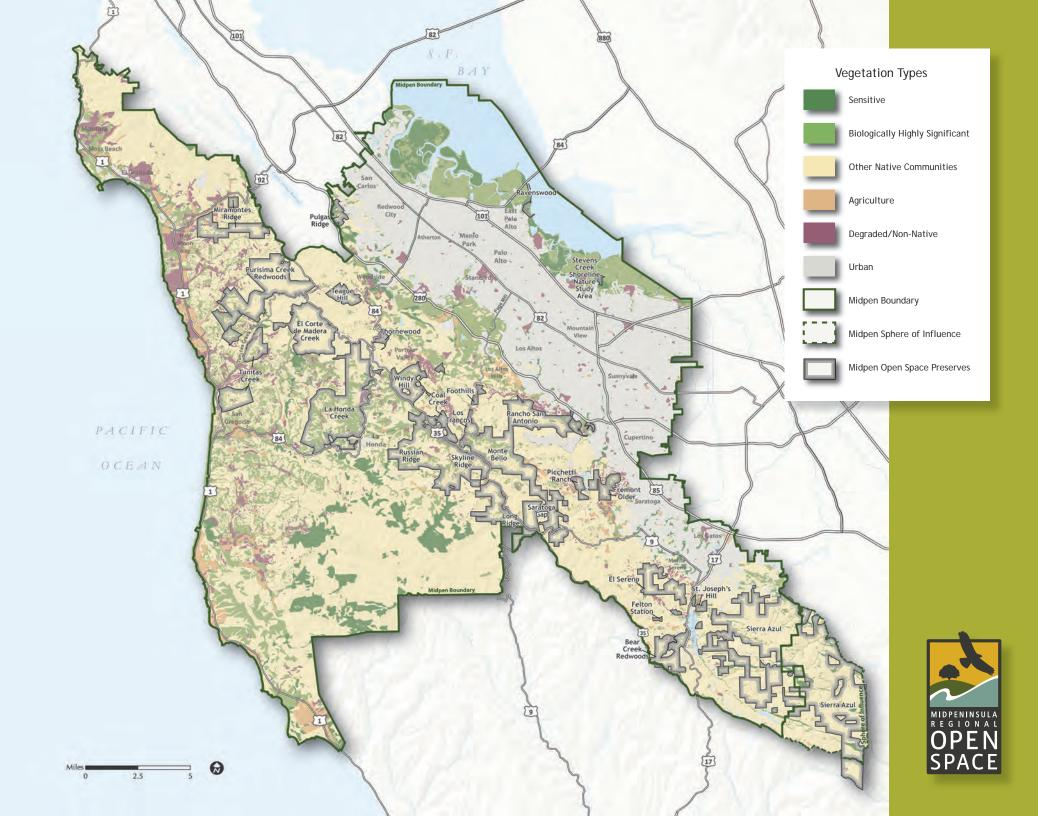


Photo above: Buckeye, Skyline Ridge Open Space Preserve by Karl Gohl; Photo below: Buckeye Tree, Skyline Ridge Open Space Preserve by Karl Gohl

This map illustrates vegetation types that were identified as sensitive or biologically highly significant within the Vision Plan Area. It was developed by integrating vegetation data for Midpen lands (MROSD 2013) with regional data from the Conservation Lands Network (BAOSC 2012) and the National Wetland Inventory (USFWS 2011) to create a composite vegetation map.

The Vision Plan Area features a complex mosaic of vegetation, which reflects the fine-scale variability in geology, soils, hydrology, and microclimate; all of which interact to give rise to a diversity of plants and animals adapted to the unique conditions. Sensitive vegetation types include naturally-restricted communities, such as serpentine grasslands and maritime chaparral, as well as once-widespread communities that have been greatly reduced as a result of land use, including old-growth redwood forests, riparian woodlands, and wetlands. Biologically highly significant vegetation types include grasslands and coastal strand communities, which support diverse assemblages of plants and animals, including many special-status species. Maintaining biodiversity within the Vision Plan Area will require conserving the sensitive and biologically highly-significant communities, as well as representative areas of the other natural communities, including the more widespread types, which provide extensive habitat and important ecosystem services.

Midpen open space preserves support 1,356 acres of sensitive communities, including serpentine communities within the Sierra Azul Open Space Preserve, saltwater wetlands in Ravenswood Open Space Preserve and Stevens Creek Shoreline Nature Study Area, and maritime chaparral at Pulgas Ridge Open Space Preserve. The grasslands of the La Honda Creek, Russian Ridge, and Skyline Ridge open space preserves are among the many acres of biologically highly significant communities within Midpen lands. Midpen resource management policies address managing vegetation, grazing, forest, wildland fire, invasive species, and ecological succession for the protection of these and other sensitive communities and habitats on Midpen lands.



Streams



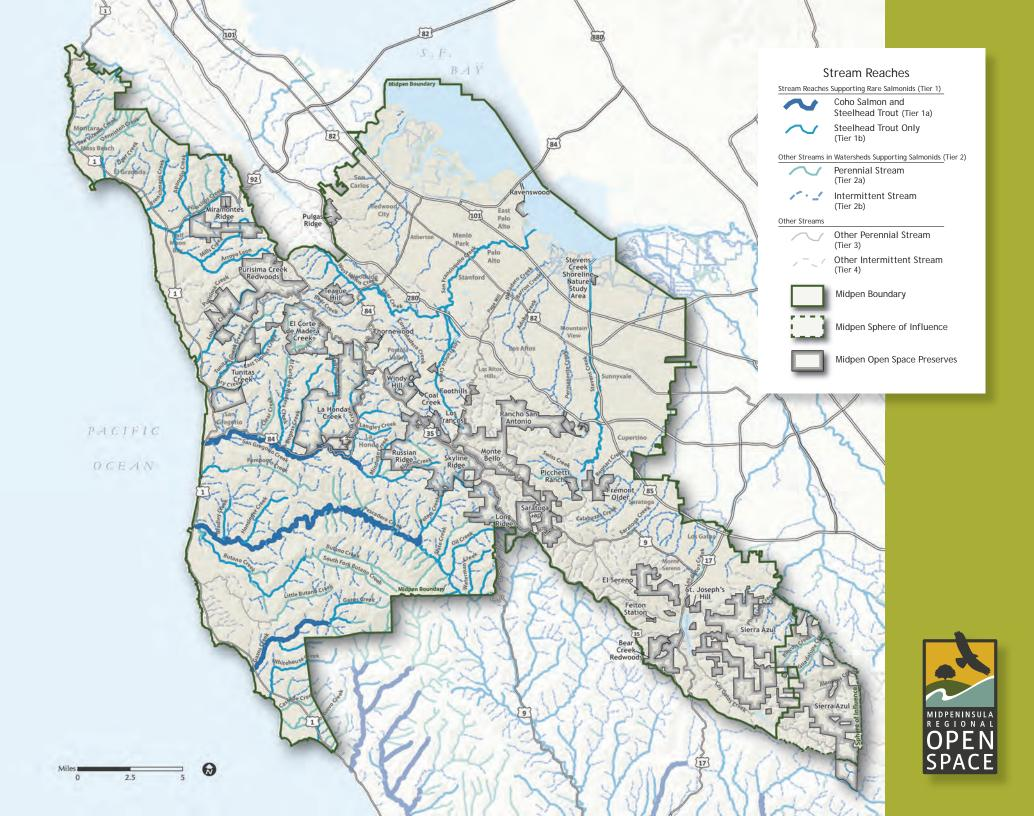
Photo above: Long Ridge Open Space Preserve; by Carolyn Genirberg Photo below: Purisima Creek Redwoods Open Space Preserve by Randy Weber

Conservation Atlas

This map shows streams within the Vision Plan Area, which were rated according to their conservation value for coho salmon and steelhead, and their hydrology; specifically, whether they flow year round (perennial) or flow seasonally in typical rainfall years (intermittent). The layer was developed by integrating stream courses from the National Hydrography Database (USGS 2012), with information about the range of coho salmon and winter run steelhead from the California Department of Fish and Wildlife (2012).

San Gregorio Creek, Pescadero Creek and Gazos Creek are Tier 1a streams that support both Coho salmon and steelhead. El Corte de Madera Creek, La Honda Creek, Russian Ridge, Skyline Ridge and Long Ridge open space preserves protect land that connects to these important streams.

Coho salmon and steelhead are anadromous fish that breed in coastal streams but live their adult lives in the Pacific Ocean. Steps to conserve these imperiled salmonids can help conserve a wide range of resident fish species and other riverine species, including foothill yellow-legged frog, California red-legged frog, western pond turtle, and San Francisco garter snake. Protection, restoration, and management of the more than 1,100 miles of streams in the Vision Plan Area can help safeguard their many other conservation values. Streams support freshwater wetlands and riparian forests, which provide important nesting habitat for many neotropical migratory birds. They provide water for animals and the riparian corridors can facilitate wildlife movement through urbanized or cultivated areas, enhancing landscape connectivity. The quality of water in these streams also influences habitat in the San Francisco Bay and Pacific Ocean, while simultaneously providing important sources of water for people.



Watersheds

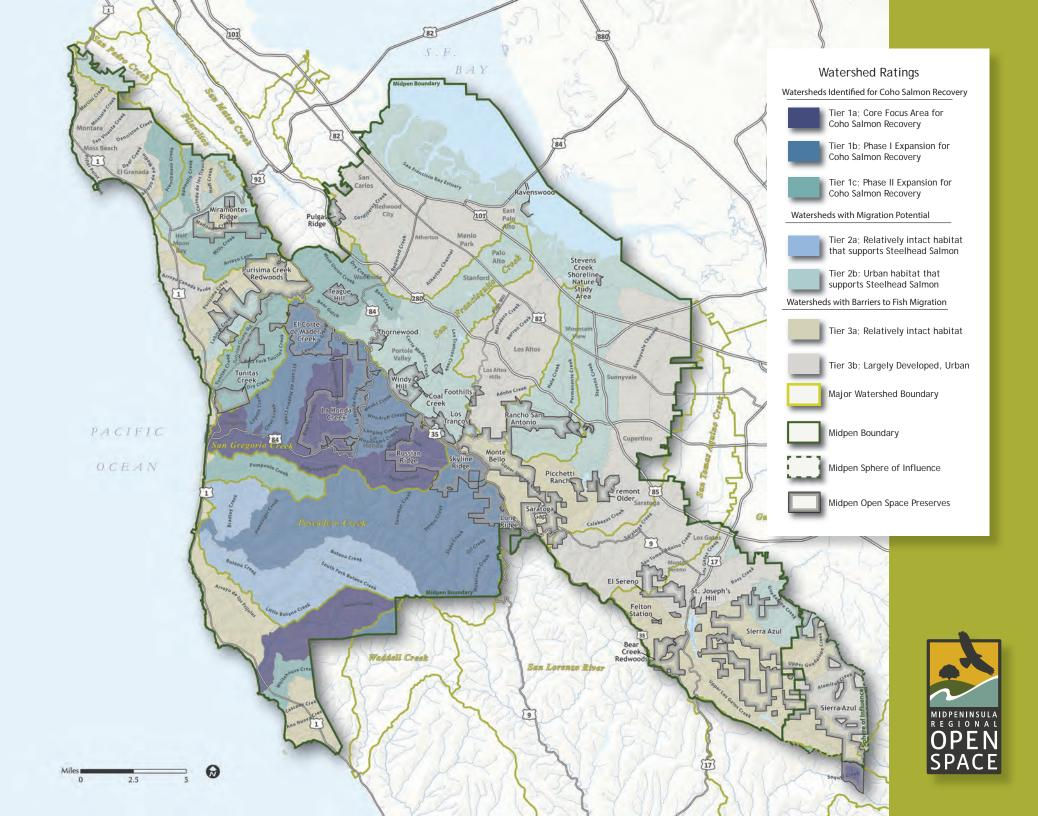


Photo above: Stevens Creek Shoreline Nature Study Area; Open Space Preserve; Photo below: Windy Hill Open Space Preserve by Robert Clark

This map illustrates watersheds within the Vision Plan Area according to their importance for recovery of rare salmonids, which breed in coastal streams and spend their adult lives in the ocean. Subwatersheds were attributed according to their importance for Coho recovery (NMFS 2010), the distribution of steelhead (CDFW 2012), and the watershed's general level of urban development (BAOSC 2012). Tier 1 watersheds are important for recovery of the endangered coho salmon as well as steelhead. Tier 2 watersheds are important for steelhead, but not coho. Tier 2a are a higher priority for conservation as they are relatively intact while Tier 2b are more urbanized. Tier 3 watersheds do not support the salmonids.

Midpen has protected approximately 20% of the land located within the highest priority watersheds; other conservation agencies and organizations have protected an additional 30%. Approximately 50% remain unprotected. El Corte de Madera, La Honda Creek, and Russian Ridge open space preserves protect land within the San Gregorio Creek watershed which is important for conservation of the coho salmon. Portions of Skyline Ridge and Long Ridge open space preserves protect lands that drain the headwaters of Pescadero Creek Watershed, also a Tier 1 watershed.

Midpen resource management policies for wildlife management and water resources feature numerous goals and practices to protect and enhance stream habitat for all riparian and riverine species, as well as to safeguard water quality. These policies address sedimentation, pollution, and unnatural barriers to upstream migration, and call for maintenance and restoration of stream habitat features, including pools created through large woody debris recruitment.



Rare Species



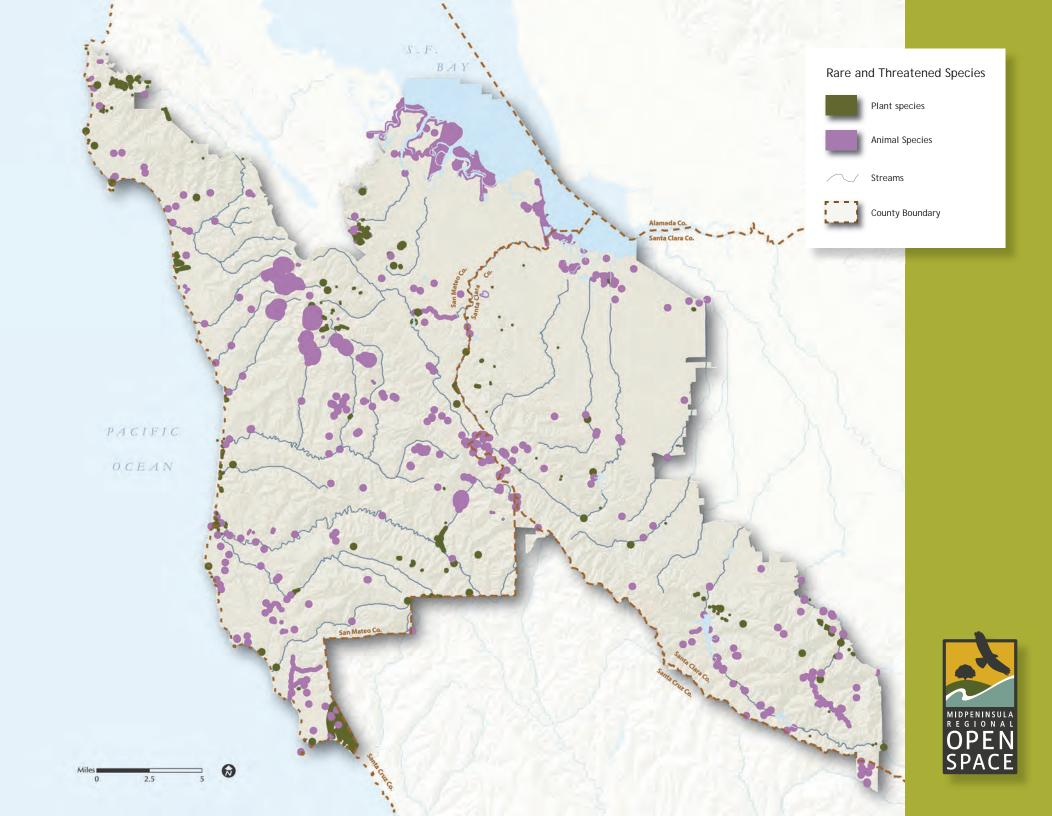
Photo above: San Francisco Garter Snake, Russian Ridge Open Space Preserve by Cindy Roessler; Photo below: Stevens Creek Shoreline Nature Study Area

This map illustrates occurrences of rare plants and animals, using data compiled from the California Natural Diversity Database (2013), the California Consortium of Herbaria (2013), the Museum of Vertebrate Zoology (2013), and various resource assessments of Midpen lands.

The Vision Plan Area is home to more than 160 special-status species, which Midpen defines as species that are state or federally listed as threatened, rare, endangered, fully protected, species of special concern, candidate species, watch list species, California Native Plant Society listed (List 1-4), US Fish and Wildlife Service Birds of Management or Conservation Concern, or locally rare species. Included in this are 11 plant and 16 animal species that are state and/or federally listed as threatened or endangered.

Many of these species co-occur in hot-spots, or areas that feature multiple sensitive species. Aquatic hot spots include coastal streams, ponds and freshwater wetlands, and wetlands fringing the San Francisco Bay; terrestrial hot spots include coastal bluffs and dunes, grasslands, serpentine communities, riparian woodlands, sandstone outcroppings, and coast redwood forests.

Midpen open space preserves contain many such hot spots, and support populations of numerous special status species, for which Midpen resource management polices incorporate numerous goals and implementation measures designed to protect and enhance their habitat. Coordinated measures



Habitat Connectivity



Photo above: Bobcat by Yamil Saenz; Photo below: Purisima Creek Redwoods Open Space Preserve by Randy Weber

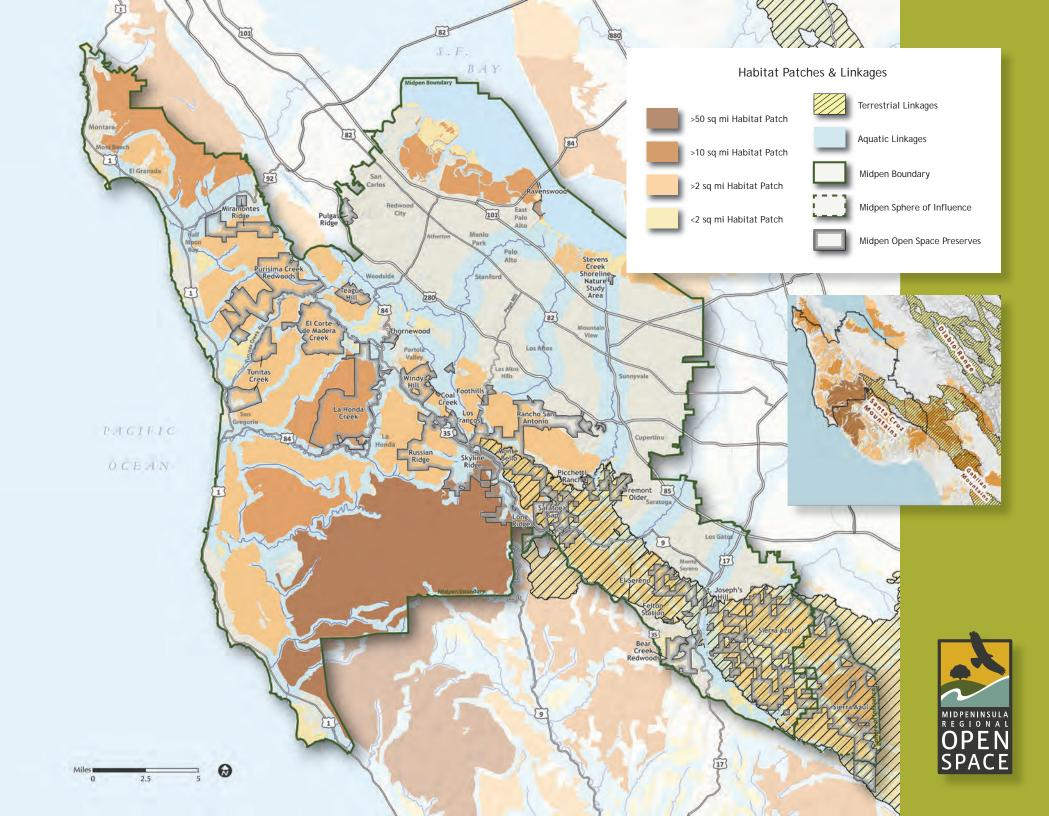
This map illustrates areas important for maintaining habitat connectivity within the Vision Plan Area. It was developed by integrating habitat patches within the Santa Cruz Mountains identified by the Land Trust of Santa Cruz County (Mackenzie et al. 2011), with the landscape linkage mapped as part of the Bay Area Critical Linkages project (BAOSC 2013).

The western portion of the Vision Plan Area contains some of the largest patches of intact habitat within the Santa Cruz Mountains. In addition, the series of 'stepping stone' patches located in the southeastern portion of the Vision Plan Area are part of the critical habitat linkage that connects the Santa Cruz Mountains to the Diablo and Gabilan ranges (see inset map).

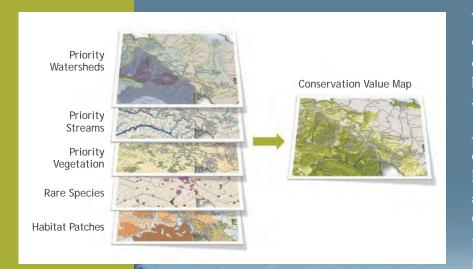
Large, interconnected patches of intact habitat can:

- support species with large home ranges such as mountain lions, for which individual habitat patches are insufficient to support persisting populations;
- facilitate species movement in response to changes in habitat suitability, to disperse to establish a new territory, and as part of seasonal or other migration;
- facilitate recolonization of habitat patches after a disturbance (e.g. fire);
- promote exchange of genetic material to facilitate population viability; and
- enable species range shifts in response to climate change.

Midpen resource management policies include numerous implementation measures designed to achieve the goal of protecting ecosystem integrity by maximizing habitat connectivity (MROSD 2011). Importantly, the Vision Plan Area features open space preserves on either side of Highway 17, which is a barrier to movement of large mammals. Midpen is actively working with its partners to promote connectivity through the region by improving opportunities for wildlife to safely cross this movement barrier.




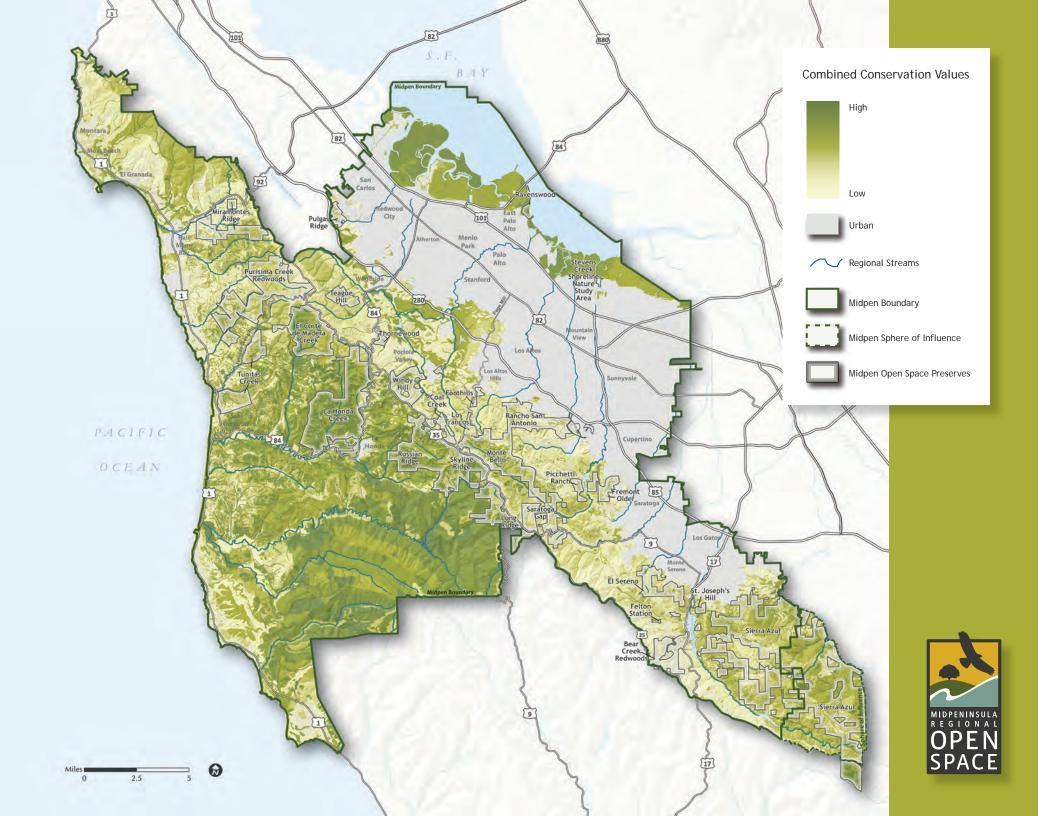
Conservation Value



This map depicts the overall value of land within the Vision Plan Area for the conservation of biodiversity. It was developed as part of the Healthy Nature Theme of the Vision Plan, by overlaying the results of analyses used to identify sensitive and biologically highly significant vegetation (page 8), priority streams (page 10), priority watersheds (page 12), rare species (page 14), and habitat connectivity (page 16).

Areas of high overall conservation values feature multiple, co-occurring biodiversity elements and therefore are important targets for conservation efforts, including habitat protection, restoration, and management. High values are concentrated along the San Francisco Bay and in the redwood forests of the Pescadero and San Gregorio creek watersheds; however, they also occur in smaller pockets scattered throughout the Vision Plan Area, in association with streams and riparian areas, ponds and wetlands, and serpentine communities.





Forest Management



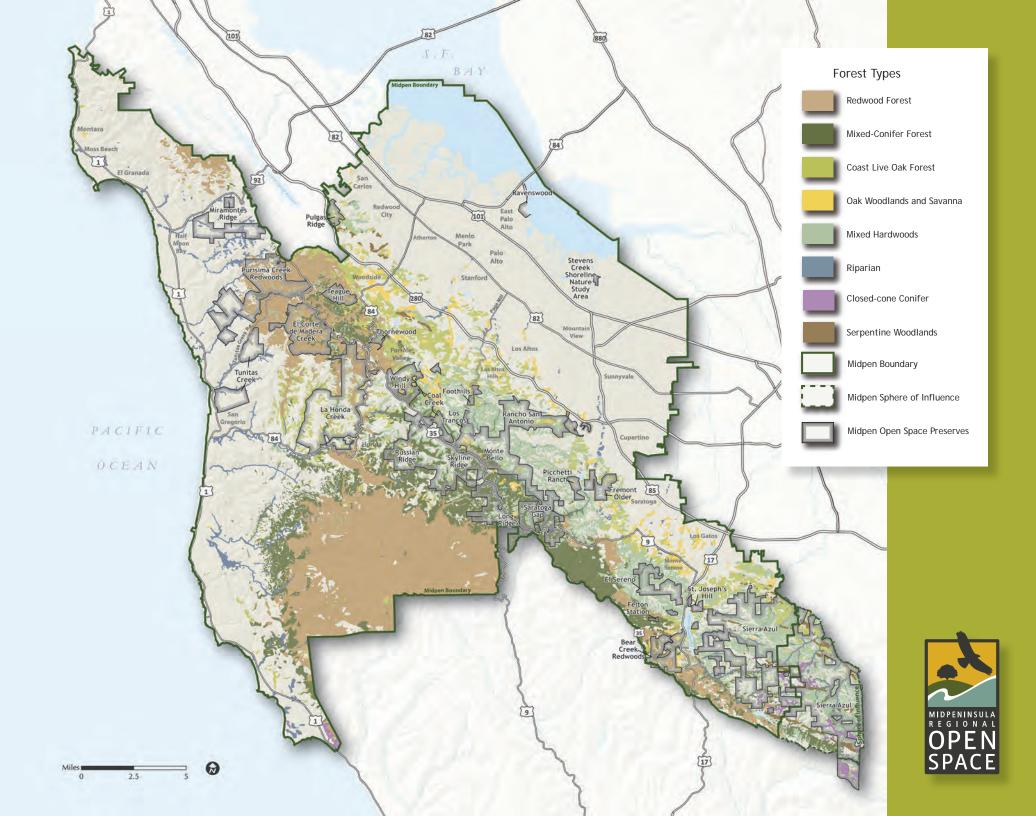
Photo above: Purisima Creek Redwoods Open Space Preserve by Karl Gohl; Photo below: Purisima Creek Redwoods Open Space Preserve by Karl Gohl

Conservation Atlas | Page 20

Forests can provide clean air and water, important wildlife habitat, beautiful scenery, and recreation opportunities. Many forests and woodlands within the Vision Plan Area have been subject to significant historic modifications including urbanization, and intense commercial logging. Such degradation can cause forest structure and species composition changes which may cause forests to be susceptible to overcrowding, disease, insects, and competition for light, water and nutrients, and increased risk of wildfire. The goal of Midpen's Forest Management Policies is to retain and promote biologically diverse, dynamic forest conditions; maintain and enhance high quality forest and aquatic habitat; encourage and enhance the development of late-seral conifer forest; provide for visitor experiences within diverse forest habitat; and promote regional fire management objectives.

Within the Vision Plan Area there is over 130,000 acres of forest and woodland habitat, and over 32,000 acres are protected within Midpen's open space preserves. This map depicts the assemblage of various forest types across the Santa Cruz Mountains. Located primarily on the western slopes, nearly 78,000 acres of forest are dominated by coast redwood and Douglas fir species, 5% of these remain in old growth condition. These forests support numerous sensitive species that require late-seral forest conditions, which are also more fire-resistant, promoting Midpen's regional fire management objectives. In addition to these conifers, closed-cone conifers are sparingly distributed throughout the Vision Plan Area. These unique species rely on fire to regenerate.

The eastern slopes of the Santa Cruz Mountains are dominated by hardwood forest and oak woodland. These are comprised of numerous oak species, madrone, tanoak, California bay, California buckeye, and riparian species. These forest communities provide habitat to numerous bird, mammal and insect species. Acorns from oak trees provide an important calorie-rich food source for many species. Slow regeneration of many oak species is a concern for restoration.



Sudden Oak Death



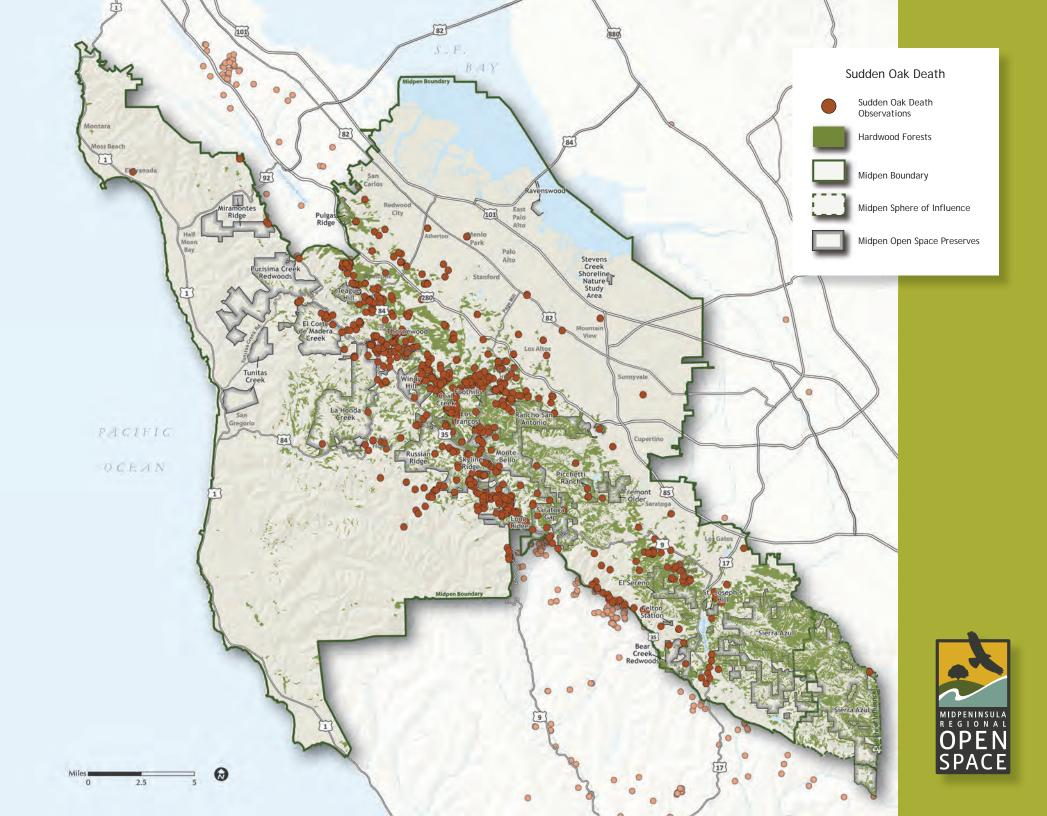
Photo above: Monte Bello Open Space Preserve by Vaibhav Tripathi; Photo below: Russian Ridge Open Space Preserve by Karl Gohl

This map illustrates observed locations of Sudden Oak Death (SOD) and the hardwood forests within the Vision Plan Area. SOD observations were synthesized from two databases: SODMap (UCB 2013) and OakMapper (Kelly et al. 2004). The vegetation map was compiled based on Midpen's vegetation map (MROSD 2013), the Conservation Lands Network (BAOSC 2012), and the National Wetland Inventory (USFWS 2011).

Sudden Oak Death is an emerging disease that has caused extensive mortality of oaks and tanoaks in coastal California. The disease can cause shifts in plant species composition and declines in populations of animals that rely on oaks, such as black-tailed deer and acorn woodpecker; it can also increase fuel and promote fire.

The Vision Plan area features the highest concentration of SOD detections in the Santa Cruz Mountains. The disease threatens to degrade the more than 47,000 acres of hardwood forest, of which 18,000 acres occur in Midpen open space preserves.

Midpen staff conduct research, monitor and manage SOD in accordance with the newly adopted Integrated Pest Management Program. This work occurs on Rancho San Antonio, Monte Bello, El Corte de Madera Creek, Los Trancos, Russian Ridge, Skyline Ridge, Long Ridge and Saratoga Gap open space preserves. Because the long-term effects of the disease on California's forests are unknown, Midpen is working with the California Oak Mortality Task Force to further study and monitor the impacts of the disease. In 2006, Midpen adopted a ten-year Sudden Oak Death plan to map oak trees on Midpen preserves that are potentially resistant to the SOD pathogen, treat a selected number of specimen oak trees, and establish collaborative funding for SOD research to help guide land management decisions.



Fire Ecology

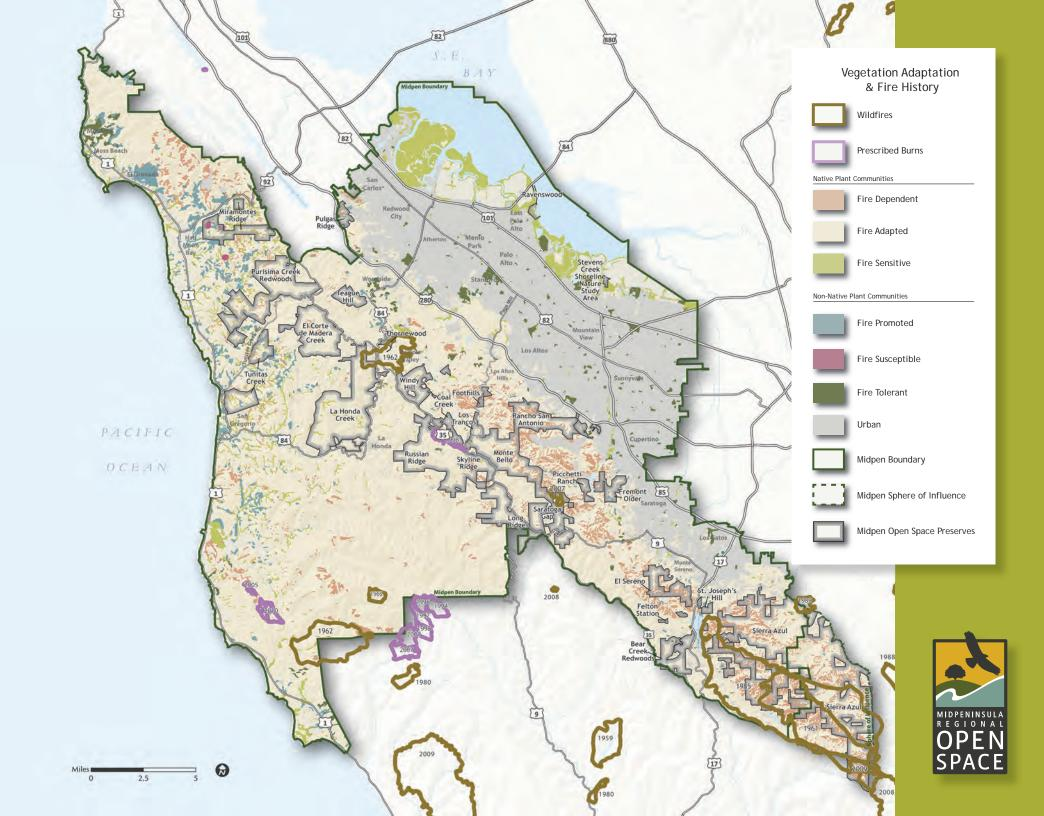


Photo above: Closed-cone pine cones, Sierra Azul Open Space Preserve by staff; Photo below: Sierra Azul Open Space Preserve by staff

This map illustrates the fire ecology of vegetation and recorded fire history of the Vision Plan Area. The vegetation layer was synthesized using the vegetation layer developed for Midpen lands (MROSD 2013) with regional data from the Conservation Lands Network (BAOSC 2012) and the National Wetland Inventory (USFWS 2011) to create a composite vegetation map. This recorded history of wildfires as well as prescribed burns was compiled by the California Department of Forestry and Fire Protection (Cal Fire 2012).

Fire plays an important role in the native plant communities within the Vision Plan Area, including by promoting establishment of fire-adapted native plants, creating and maintaining early successional habitat conditions required by some animals, and cycling nutrients. To facilitate planning, the plant communities within the Vision Plan Area were generally characterized based on the response of the dominant species within each community to fire. Fire dependent communities, such as closed-cone conifer woodlands and chaparral, are dominated by native plant species that cannot persist without recurring fire. Fire sensitive communities are dominated by native plants that are killed by fire, and/or do not regenerate well following fire, such as riparian and wetland communities. Other native communities were classified as fire adapted as they feature species adapted to fire within the natural range of variation of the disturbance regime.

Fire can also promote the invasion and spread of non-native plants. Communities dominated by non-native plant species were classified as fire promoted, if fire facilitates the establishment of the dominate species, such as acacia, eucalyptus, and pampas grass. Fire susceptible non-native plant communities are those dominated by plant species that are killed by, and do not regenerate well following, fire, such as poison hemlock. Other non-native communities were classified as fire tolerant, as they feature species adapted to fire, which is unlikely to promote spread, or present an effective control technique.



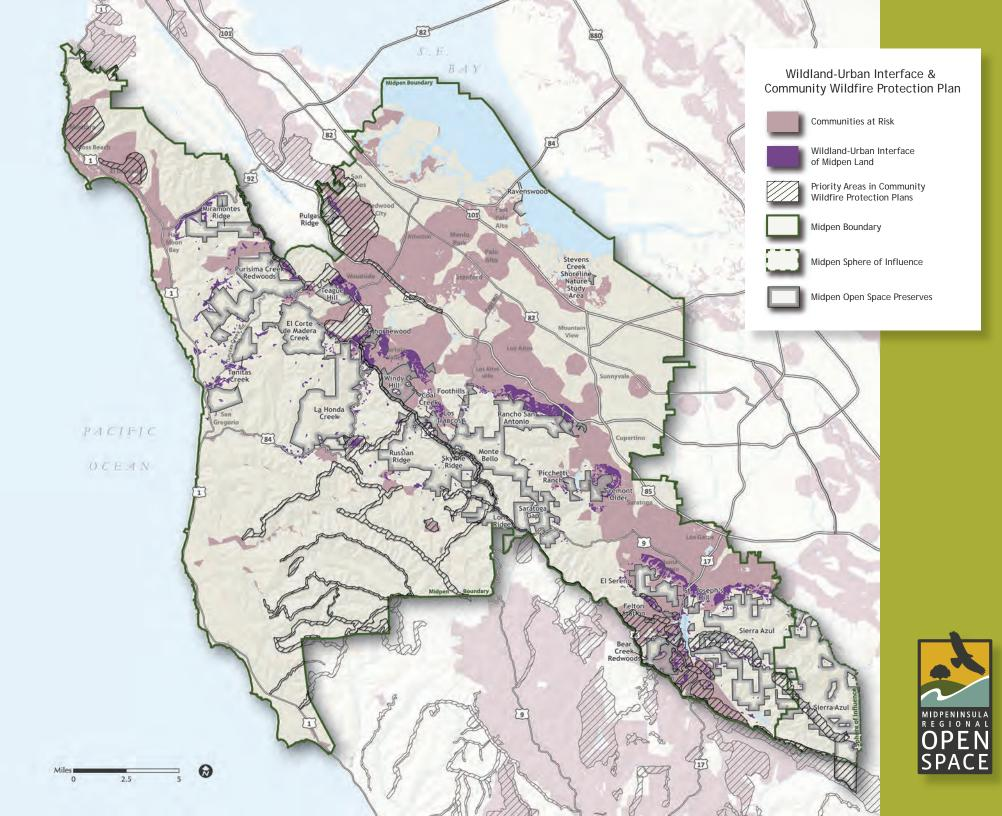
Fire Threat



Photo above: Russian Ridge Open Space Preserve by Jack Owicki; Photo below: Russian Ridge Open Space Preserve by Jack Owicki

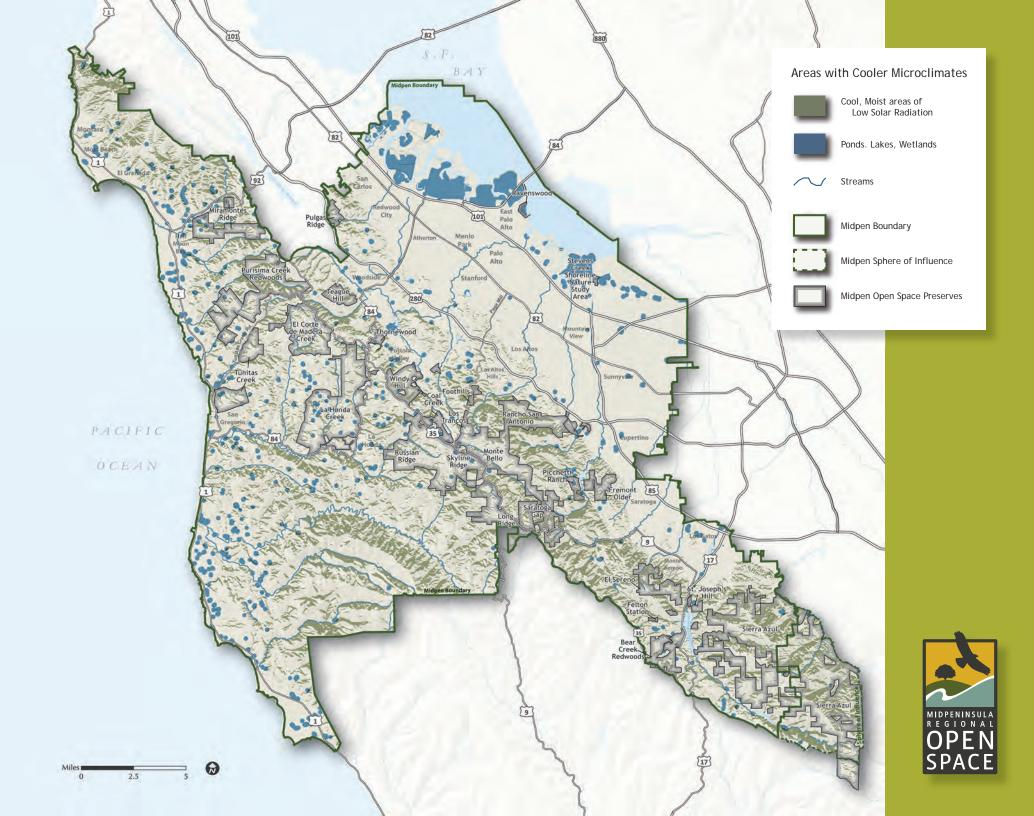
Though a natural part of the Mediterranean ecosystems within the Vision Plan Area, fire poses a threat to lives and property, particularly at the Wildland-Urban Interface (WUI)—the transition zone between wildlands and developed areas. For Midpen lands, the WUI was mapped as areas of development within a half mile of Midpen open space preserves. At the statewide level, CalFire designated Communities at Risk: areas with at least one house per 20 acres that are located within 1.5 miles of areas characterized as having high, very high or extreme fire threat. To address the threat posed by wildfire in the region, fire agencies worked in partnership with landowners and the broader public to develop Community Wildfire Protection Plans (CWPPs) for the San Mateo and Santa Cruz counties, and the Lexington Hills in Santa Clara County. These plans identify Priority Areas for fuel reduction and other fire prevention practices to protect people and property from wildfires. Midpen participated in development of the CWPPs, which include Priority Areas located in Midpen open space preserves, including Pulgas Ridge, Bear Creek Redwoods, and Sierra Azul, and along Highway 35 within Saratoga Gap, Long Ridge, Skyline Ridge, Monte Bello, Russian Ridge, Coal Creek, and Windy Hill open space preserves.





Potential Climate Change Refuges





Acknowledgments

Midpen GIS Staff

Michele Childs, GIS Technician Casey Hiatt, GIS Administrator Jon Montgomery, GIS Technician Intern

Midpen Natural Resources Staff

Matt Baldzikowski, Natural Resource Planner III Kirk Lenington, Natural Resource Department Manager

Consultants

Jodi McGraw (Jodi McGraw Consulting) Justin Burks (Jodi McGraw Consulting) Deborah Mills (Mills Design)



Russian Ridge Open Space Preserve

Citations

Bay Area Open Space Council (BAOSC). 2012. Watershed integrity analysis and vegetation in the 10-county Bay Area [Report and GIS data]. Conservation Lands Network. Accessed at: www.bayarealands.org/. Berkeley, CA.

Bay Area Open Space Council (BAOSC). 2013. Habitat patches, and terrestrial and aquatic linkages [Report and GIS data]. Bay Area Critical Linkages Project report and GIS data. Accessed at: www.bayarealands.org/. Berkeley, CA.

Cayan, D. R., A. L. Luers, G. Franco, M. Hanemann, B. Croes, and E. Vine. 2008. Overview of the California climate change scenarios project. Climatic Change 87 (S1) (January): 1-6. doi:10.1007/s10584-007-9352-2.

California Consortium of Herbaria (CCH). 2013. Database of Herbarium Specimens in California Herbaria [GIS data]. Accessed March 2013. Accessed at: cjeps.berkeley.edu/consortium/. Berkeley, CA.

California Department of Fish and Game (DFG). 2012. Geographic range of Winter Run Steelhead (Oncorhynchus mykiss) in California [GIS data]. Northern Region, Environmental Resource Information Service. Sacramento, CA.

California Department of Fish and Wildlife (CDFW). 2013. Rare species and community occurrences [GIS Data]. California Natural Diversity Database (CNDDB). Released May 2013. Sacramento, CA.

California Department of Forestry and Fire Protection (Cal Fire). 2012. Recorded fire history [GIS data]. Fire and Resource Assessment Program. Accessed at: frap.cdf.ca.gov/data/frapgisdata-subset.php. Sacramento, CA.

California Department of Forestry and Fire Protection (Cal Fire). 2013. Harvest boundaries for Timber Harvest Plans (THPs) and Non-Industrial Timber Management Plans (NTMPs) between 1997 and 2012 and between 1991 and 2012, respectively [GIS data]. Accessed at: ftp://ftp.fire.ca.gov/forest/. Santa Rosa, CA.

Kelly, N. and K. Tuxen. 2003. WebGIS for sudden oak death in coastal California. Computers, Environment and Urban Systems 27 (5): 527-547 [Journal article and GIS data]. Berkeley, CA.

Mackenzie, A., McGraw, J. and M. Freeman. 2011. A Conservation Blueprint: An Assessment and Recommendations from the Land Trust of Santa Cruz County [Report and GIS data]. Land Trust of Santa Cruz County, Report and GIS data for habitat patches. May 2011. 223 pages.

Midpeninsula Regional Open Space District (MROSD). 2011. Resource Management Policies. October 2011. Los Altos, CA. 114 pages.

Midpeninsula Regional Open Space District (MROSD). 2013. Geographic Information System data provided to develop the Vision Plan: District Wildland-Urban Interface, composite rare species occurrences, District-wide vegetation, water bodies, ponds and wetlands, MROSD Open Space District Preserves, other open space lands, District Vision Plan Area boundary, major roads, hillshade, and coastline [GIS data]. Los Altos, CA.

Museum of Vertebrate Zoology (MVZ). 2013. Museum Collections of California Vertebrates [GIS Data]. Accessed May 2013. Accessed at: http://mvz.berkeley.edu/Collections.html. Berkeley, CA.

National Marine Fisheries Service (NMFS). 2010. Public Draft Recovery Plan for Central California Coast coho salmon (*Oncorhynchus kisutch*) Evolutionarily Significant Unit [Report and GIS data]. National Marine Fisheries Service, Southwest Region. Santa Rosa, CA.

University of California at Berkeley (UCB). 2013. Sudden Oak Death occurrences in North America [GIS data]. Accessed April 2, 2013 at: nature.berkeley.edu/garbelotto/english/sodmap.php.

United States Fish and Wildlife Service (USFWS). 2011. California wetlands [GIS data]. Ventura Fish and Wildlife Office, Ventura, CA.

United States Geological Survey (USGS). 2012. National Hydrography Database: streams, water bodies, and seeps and springs in California [GIS Data]. Sacramento, CA.





Midpeninsula Regional Open Space District

330 Distel Circle Los Altos, California 94022-1404 Phone: 650-691-1200 • Fax: 650-691-0485 E-mail: info@openspace.org Web site: www.openspace.org



