
MIDPENINSULA REGIONAL OPEN SPACE DISTRICT

GENERAL INFORMATION

of exploration in mind, we invite you to enjoy the Midpeninsula Regional Open Space District preserves. These 26 extraordinary preserves include nearly 65,000 acres of permanently protected open space, from redwood forests to bay shoreline. We encourage you to participate in the wide variety of adventures offered inside Outdoor Activities. The activity durations listed are averages based on our experience – always allow extra time in your schedule for unusual circumstances, or the slower pace of some

groups. Please arrive a little early to ensure a prompt start for each activity. The activities are FREE; some require reservations.

All activities are developed and led by docents who have completed a District natural history training program. These docents volunteer their time to share their knowledge of nature with you. For more information about the volunteer docent program, visit the District's website at openspace.org, or phone the District at 650-691-1200 weekdays, 8:30am to 5:00pm.



ACTIVITY GUIDELINES

To Ensure Your Experience is Enjoyable, Please Review this Information

- For all hikes, wear boots or sturdy walking shoes appropriate for rugged trails. Dress in or bring layers (T-shirt, long-sleeved shirt, sweater, and/or jacket). The weather can be unpredictable. No matter what season it is, be prepared for rain, wind, fog, or sun!
- Carry ample drinking water with you – water is not available on preserves. Bring sun protection (hat, sunscreen) and consider insect repellent.
- If you have internet access, you are advised to check the District website – Outdoor Activities and Trail Conditions – for possible notifications before heading out to a docent-led activity. Occasionally activities must be cancelled or trails closed with little notice.
- Heavy rain cancels hike activities unless otherwise noted in the description. If there is light rain or the threat of rain, go to the meeting place. Docents will plan to meet participants and discuss hike options – route or duration may be altered due to weather and trail conditions.

- Participants are encouraged to make personal decisions on comfort, safety, and willingness to drive or hike in stormy or threatening weather conditions.
- For a mountain bike or horseback ride, heavy rain within two days prior to the activity will cancel it.
- Equestrians must provide their own horses (no stallions). Lead lines are required and breast collars are recommended for all horses, and helmets must be worn by all riders under age 18.
- Hikers yield to horses; bicyclists yield to hikers and horses.
 Observe trail speed limits (15 mph max; 5 mph when passing).
- Please be courteous, stay alert, and make your presence known to other trail users well in advance, particularly when approaching from behind.
- Restrooms are not available at all preserves; please plan accordingly.
- Please carpool if possible. Parking is limited in many locations.



Special Note

If you have a group of 8 or more people who would like to attend a docent-led activity listed here, please contact the Interpretation and Education Program Manager to discuss in advance at 650-625-6536 or docent@openspace.org. Other arrangements may need to be considered for your group.

Header photo: Monte Bello Open Space Preserve by Frank Crossman

WHERE TO MEET

Directions to preserves featured in this season's schedule of *Outdoor Activities* are listed below. Some preserves have more than one access point. Some activities meet at different locations than where the activity will actually occur. If an activity does not meet at the preserve listed, or if there is more than one preserve access point, the alternate meeting location will be indicated in italics on a separate line following the preserve name as part of the activity header. (For example: **Skyline Ridge** *Meet: Russian Ridge* or **Russian Ridge** *Meet: Caltrans vista point*). If no information follows the preserve name, then refer to the detailed directions for the preserve or alternate meeting location listed below.

Note: Restrooms are not always available; please plan accordingly.

PLEASE CHECK THE LISTED DESCRIPTION TO MAKE SURE YOU MEET YOUR ACTIVITY LEADER AT THE CORRECT LOCATION.

DANIELS NATURE CENTER

Park at the Russian Ridge Preserve parking lot on the northwest corner of the Skyline Boulevard (Highway 35) and Page Mill/Alpine Road intersection (across Skyline Blvd. on the right). Walk to Alpine Pond at Skyline Ridge Preserve by going through the tunnel under Alpine Rd. The Nature Center is a small gray building on the east shore of Alpine Pond.

EL CORTE DE MADERA CREEK

Meet at the Preserve parking lot located on the west side of Highway 35 (Skyline Boulevard), about 1.0 mile south of the Caltrans Skeggs Point parking area and 2.7 miles north of the intersection of Highway 35 and Highway 84.

FREMONT OLDER

Meet at the Preserve parking lot on Prospect Road in Cupertino. Exit Highway 85 at De Anza Boulevard. (From northbound 85 turn left on De Anza Blvd. and from southbound 85 turn right on De Anza Blvd.) Travel on De Anza Blvd. (toward the mountains) for about 0.5 miles. Turn right on Prospect Rd. At the first stop sign, turn left and cross the railroad tracks to remain on Prospect Rd. Follow Prospect Rd. for 1.3 miles, turning left after the Saratoga Country Club, until you reach the Preserve parking lot.

LA HONDA CREEK

Meet at the Sears Ranch Road parking lot off Highway 84 in La Honda. From I-280, exit Sand Hill Road and head west. Turn right onto Portola Road; make a sharp left onto Hwy. 84 West. Turn right onto Sears Ranch Road (13.6 miles). From Highway 1, take Hwy. 84 East/La Honda Road/San Gregorio Road and turn left on Sears Ranch Road (9.2 miles).

LONG RIDGE

Meet at the roadside pullout area for Peters Creek Trailhead on the west side of Skyline Boulevard, 3.6 miles north of Highway 9 or 3.3 miles south of Page Mill Road. Traveling from the north on Skyline Blvd., the pullout is just past Portola Heights Road on the right. From the south, the pullout is near the Palo Alto city limits sign on the right. There is additional parking across Skyline Blvd. at the Grizzly Flat trailhead (Santa Clara County Park).

LOS TRANCOS

Meet at the Preserve parking lot on Page Mill Road (across from Monte Bello Preserve), 7 miles west of I-280 or 1.5 miles east of Skyline Boulevard. Those traveling from I-280 on Page Mill Rd. should allow approximately 35 minutes travel time.

MONTE BELLO

Meet at the Preserve parking lot on Page Mill Road (across from Los Trancos Preserve), 7 miles west of I-280 or 1.5 miles east of Skyline Boulevard. Those traveling from I-280 on Page Mill Rd. should allow approximately 35 minutes travel time.

PICCHETTI RANCH

From the intersection of I-280 and Foothill Expressway, go 3.5 miles southwest (toward the mountains) on Foothill Boulevard/Stevens Canyon Road. Turn right on Montebello Road. The Preserve is 0.5 miles up Montebello Rd. on the left.

PULGAS RIDGE

From I-280, exit Edgewood Road. Drive 0.75 miles on Edgewood Rd. toward San Carlos/Redwood City. Turn left (north) on Crestview Drive, then immediately turn left on Edmonds Road. Follow Edmonds Rd. to the Preserve parking lot entrance on the right.

PURISIMA CREEK REDWOODS

North Ridge parking lot: This entrance is on Skyline Boulevard next to the now closed Kings Mountain Country Store. The parking lot is 4.5 miles south of Highway 92, and 8.1 miles north of Highway 84.

Purisima Creek Road entrance: From the Highway 92 and Highway 1 intersection in Half Moon Bay, travel south on Hwy. 1 approximately 4.3 miles. Turn left on Verde Road. After turning on Verde Rd. and traveling 0.25 miles, continue straight to remain on what becomes Purisima Creek Road. (Verde Rd. splits off to the right.) Travel approximately 3.7 miles on Purisima Creek Rd. to reach the Preserve.

RANCHO SAN ANTONIO

From I-280, take Foothill Boulevard south and turn right almost immediately onto Cristo Rey Drive. Continue about 1.0 mile, veer right around the traffic circle, and turn left into the park. Go to the lot farthest to the right and meet near the restroom at the bottom of the hill.

RUSSIAN RIDGE

Meet at the main Preserve parking lot on the northwest corner of the Skyline Boulevard (Highway 35) and Page Mill/ Alpine Road intersection (across Skyline Blvd. on the right), about 9 miles west of I-280. Those traveling from I-280 on Page Mill Rd. should allow approximately 40 minutes travel time.

Mindego Gateway parking lot: Continue on Alpine Road past the main Preserve parking lot for another 1.5 miles. The Mindego Gateway parking lot is on the right. Allow 45 minutes travel time from I-280.

SARATOGA GAP

Meet at the Caltrans vista point on the southeast corner of the Skyline Boulevard (Highway 35) and Highway 9 intersection.



Fremont Older Open Space Preserve

SIERRA AZUL

Jacques Ridge parking lot: Meet at the parking lot located near the intersection of Hicks Road and Mt. Umunhum Road in San Jose. Exit Highway 85 at Camden Avenue. (From northbound Hwy. 85 turn left on Branham Avenue and then turn left on Camden Ave. and from southbound Hwy. 85 turn left on Camden Ave.) Travel on Camden Ave. about 1.6 miles. Turn right on Hicks Rd. and travel for about 6.3 miles. Turn right on Mt. Umunhum Rd. The Preserve parking lot will be on the right.

Mount Umunhum Summit parking lot:

Meet at the parking lot at the top of Mt. Umunhum Road. Exit Highway 85 at Camden Avenue. (From Southbound Hwy. 85 turn left on Camden Ave. From northbound Hwy. 85 turn left on Branham Avenue, then left on Camden Ave.) Travel on Camden Ave. about 1.6 miles. Turn right on Hicks Road and travel for about 6.3 miles. Turn right on Mt. Umunhum Road and travel for 5.3 miles to the Preserve parking lot on the left.

SKYLINE RIDGE

Meet at the Preserve parking lot on Skyline Boulevard located one mile south of the Skyline Blvd. (Highway 35) and Page Mill/Alpine Road intersection. After entering the Preserve, turn right and go to the farthest parking lot. Those traveling from I-280 on Page Mill Rd. should allow approximately 45 minutes travel time.

Equestrian parking lot:

After entering the Preserve, proceed to the farthest parking lot on the left. Those traveling from I-280 on Page Mill Rd. should allow approximately 45 minutes travel time.

ST. JOSEPH'S HILL

Lexington Reservoir Dam: Meet at the County boat launch parking lot next to the Lexington Reservoir Dam. From southbound Highway 17, take the Bear Creek Road exit, cross over the highway, and go 0.4 miles north on Highway 17 to Alma Bridge Road. Follow Alma Bridge Rd. over the top of the dam. Continue beyond the dam as the road jogs to the right. Turn right into the parking lot just before the road veers to the left. A Santa Clara County Park parking fee is in effect.

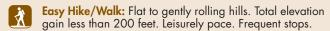
WINDY HILL

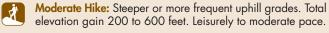
From I-280, exit Alpine Road in Portola Valley. Go south on Alpine Rd. about 2.9 miles to Portola Road (the first stop sign). Turn right on Portola Rd. and travel 0.8 miles to the parking lot on the left side of the road.

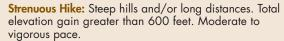


Rancho San Antonio Open Space Preserve

KEY TO SYMBOLS







Suitable for children: must be accompanied and supervised by an adult. See the activity description for any additional information.

Wheelchair accessible.

Stroller accessible: Jogger-type suggested.

Meal/Snack break: Bring a lunch, dinner, or snack as appropriate.

Dogs on leash: Well-behaved and socialized dogs are allowed, and must be controlled on a maximum six-foot leash.

Equestrian Ride: Riders under age 18 must wear a helmet. Lead lines are required and breast collars are recommended for horses. Equestrians must provide their own horses (no stallions).

Reservations required: Reservations for activities requiring them will only be accepted within the two (2)-week period just before the activity date. To make a reservation or a cancellation, visit the District's Web site www.openspace.org/reservations or call 650-691-2150 (enter 2). If you provide information prior to the reservation acceptance period, it will not be processed. Please limit your reservation to a maximum of four (4) people.



Easy Nature Ride: Slow, leisurely pace, minimal climbing, and multiple stops to observe nature.

Introductory Mountain Bike Ride: Outings include demonstration and practice emphasizing trail etiquette and techniques required for dirt riding followed by a 5- to 7-mile ride on fire roads and single-track trails, with occasional natural history stops. Riders should be in good physical condition to perform climbs and descents.

Intermediate Mountain Bike Ride: Intended for participants with dirt single-track riding experience; able to climb and descend steep and moderately-rough trails. Recreational ride at a moderate/brisk pace; 8+ miles on a wide range of fire roads and single-track trails. For experienced riders in very good physical condition with good endurance.



Advanced Mountain Bike Ride: Intended for participants with dirt single-track riding experience; competent at climbing and descending steep and rough trails. Moderate to fast pace, 10+ mile ride on a wide variety of trail conditions. For experienced riders with a high level of physical fitness and excellent endurance.

Note: For all rides, bicyclists must wear helmets and bikes must be in good condition, and the participants must be very familiar with the operation of gears and brakes. Mountain bikes are strongly recommended for all except the Easy Nature Rides. Easy Nature, Introductory, and Intermediate Rides include a natural history component that is provided by the docents during the rest stops. Advanced rides develop and improve mountain bike skills – any natural history discussion stops are secondary to the overall riding experience.

SEPTEMBER

Earthquake Walk

Sunday • September 1 Los Trancos • 3mi 2:00pm to 4:30pm



Join docents John Seyfarth and Lyle Rice for a fun and educational hike along the San Andreas Fault. You'll stop to discuss the wonder of plate tectonics, examine remnants left by thousands of major

earthquakes, and learn how to prepare for future earthquakes. Families with engaged children (who are attentive listeners and capable of hiking several miles) are welcome on this leisurely-paced outing with minimal elevation



Los Trancos Open Space Preserve

change. (Note: This popular hike is not suitable for large groups, thank you.)

Explorer Hike: Nutmegs of Red Mountain

Wednesday • September 4 Long Ridge • 5mi Meet: Saratoga Gap 10:30am to 2:30pm



Set off from the Saratoga Gap vista point to look for California nutmeg trees with docents Kate Gudmundson, Laura Levin, and Mary Brunkhorst. You'll enjoy a mostly shaded route along the Nutmeg and Red Mountain Trails on this moderately paced hike with an approximately 600 feet of elevation gain. You'll have time to observe and learn about some of the flora and fauna of this beautiful, quiet southern portion of the Preserve.

Strategies of the Chaparral

Friday • September 6 St. Joseph's Hill • 3.5mi Meet: Lexington Reservoir Dam 8:00am to 11:00am



Have you ever wondered how the plants in the chaparral community survive during the hot, dry conditions of summer? Chaparral plants grow on thin rocky soil on south-facing slopes! Learn the adaptation strategies that allow these plants to thrive in harsh conditions with docents Jumana Latif and Lyle Rice on a moderately-paced hike. Expect an elevation gain between 600- to 1,200-feet and be rewarded with sweeping views of Lexington Reservoir and surrounding Santa Cruz Mountains.

Stop In and Explore

As seasons change, so do the interactions of life at the edge of Alpine Pond. You are

invited to bring family and friends to discover the David C. Daniels Nature Center on

12:00 pm and 5:00 pm. You can enjoy an

audio nature tour (loaner listening devices

about natural communities and larger-than-

life pond strata mobiles, take a pond prowl, study live aquatic organisms "borrowed"

companions on nearby tables (pack out your

own trash please!). Autumn is an amazing

season for a visit. (Note: The Nature Center

4:00 pm for the remainder of the season.)

hours change on October 19 to 11:00 am -

from Alpine Pond with the assistance of

a docent, or enjoy a picnic with your

available to "check out"), view displays

Saturdays and Sundays this fall between

Saturday and Sunday September 7 and 8 **Daniels Nature Center** 12:00noon to 5:00pm









Monte Bello Open Space Preserve

Morning Serendipity

Thursday • September 12 Monte Bello • 4mi 9:30am to 12:30pm



Join docents John Seyfarth and Gerri Tiernan for a leisurely-paced morning hike high above the valley. You'll explore the many delights that nature has to offer along the Stevens Creek Nature and Canyon Trails below the slopes of Black Mountain. You'll learn a little bit about local history and earthquake geology, discover wildflowers, and look for animals or their signs - birds, mammals, salamanders, slugs. Capable, attentive children 10 years and older are welcome.



Redwood Oxygen

Purisima Creek Redwoods • 5.2mi Meet: Purisima Creek Road entrance 10:30am to 3:15pm





Find out why you'll be breathing some of the cleanest air in the world with docents Bob Segalla, Sam Berry and Sabra Abraham on the Purisima Creek and Craig Britton Trails. This is a leisurely-paced out and back hike through a cool mystical forest and is suitable for capable children. Reservations are required and will be accepted on or before August 25.



St. Joseph's Hill Open Space Preserve

Scenic Aerobic Hike

Wednesday • September 11 Los Trancos • 5mi 10:00am to 1:00pm



Join docents Huey-Shin Yuan, Mary Brunkhorst, and Fran Keeler for a moderately-paced, exercise focused hike on trails with beautiful scenery. Scenic Aerobic hikes are offered at different preserves every second Wednesday. The route of each hike will be determined by the docents based on current trail and weather conditions.

Moonlight on Black Mountain

Friday • September 13 Monte Bello • 5mi 6:15pm to 10:00pm







Docents Linda Wegner, Dave Kocsis, Lindsay Joye, and Alex Woo will guide you on this moderately-paced hike to Black Mountain starting in daylight and returning under full moonlight. You'll learn the history of this beautiful preserve and enjoy gorgeous dusk and nighttime views of the bay and out toward the coast. Bring a flashlight with a red cellophane cover for if you have one, as well as a snack and layered clothing for changeable weather. (Note: Early departures are not possible on this hike; for safety you need to stay with the group for the planned duration.) Reservations are required and will be accepted on or after August 30.

Stop In and Explore

Sunday • September 15 **Daniels Nature Center** 12:00noon to 5:00pm





Please see the description for September 7.

NOTE: The Daniels Nature Center will be closed on Saturday, September 14 to allow volunteers to attend the annual recognition event held in their honor.

Explorer Hike: Sounds of Late Summer

Wednesday • September 18 Skyline Ridge • 4mi 10:30am to 2:30pm





Explore woodland, grassland, and riparian habitats for signs and sounds of late summer and early autumn with docents Mary Brunkhorst, Laura Levin, and Chris Christensen. Proceeding along the Ipiwa, Sunny Jim, and Horseshoe Loop Trails at a leisurely pace, you'll pause at intervals to listen to the sounds of nature and discuss seasonal changes in the plant and animal life around you. On a clear day, you'll enjoy views of the Pacific Ocean.

Reigning Riders Tour

Thursday • September 19 Russian Ridge • 13mi Meet: Skyline Ridge equestrian parking lot 9:30am to 3:00pm





Join docent Teri Baron with assistance from an equestrian trail patrol volunteer and visit one of the Preserve's newer areas - Mindego Hill. You'll be traversing two preserves while keeping your reins reigning your very own trusty steed. This ride affords sweeping vistas and cool breezes from the coast. Horses should be fit and in good shape. Bring halters for a lunch stop. Reservations are required and will be accepted on or after September 5.

Nature at Night

Friday • September 20 Monte Bello • 4mi 5:45pm to 10:30pm



When the sun sets, not all of nature goes to sleep - some remain active in the cool darkness of night. Join docents Paul Billia, Debbi Brusco, and Katherine Greene as you witness the changes that occur along the Stevens Creek Nature Trail as day moves into night. The hike begins with a walk down to Stevens Creek where you'll stop to enjoy your dinner as darkness descends. On your return hike you'll be vigilant for the sights and sounds of nature at night. Bring a pad or plastic to sit on and a flashlight - red filters will be provided. The hike includes a 400-foot elevation gain. Reservations are

required and will be accepted on or after September 6.



Skyline Ridge Open Space Preserve

Ferns and Their Allies

Saturday • September 21 Purisima Creek Redwoods • 2.2mi Meet: Purisima Creek Road entrance 9:30am to 12:00pm



In addition to the usual sword ferns, wood ferns, and giant chain ferns, the shady redwood canyon of lower Purisima Creek is home to the little-known Dudley's sword fern – don't know it? Then join docents Frances Reneau and Helena Cohen on a slow-paced discovery walk with frequent stops. You'll also look for horsetail and any mosses not completely dried up by the end of summer. Bring a magnifying lens if you have one. Reservations are required and will be accepted on or after September 7.

Stop In and Explore

Saturday and Sunday September 21 and 22 **Daniels Nature Center** 12:00noon to 5:00pm







Please see the description for September 7.

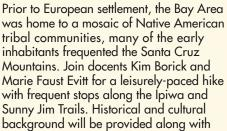
Umunhum Vistas

Sunday • September 22 Sierra Azul • 4mi Meet: Mt. Umunhum summit parking lot 8:45am to 1:30pm

Join docents Greg Azevedo and Gordon Ferguson for a visit to the Mount Umunhum summit and a leisurely hike on the upper slopes. Discover and learn local history, and the flora of the area while enjoying sweeping views of Santa Clara Valley and the surrounding Preserve landscape.

Ohlone Footsteps

Sunday • September 22 Skyline Ridge • 2mi Meet: Russian Ridge 10:00am to 12:30pm



examples of indigenous material used by California Native people and of their practices in managing the local landscape. You'll walk where Native people walked and discover what drew the Ohlone people time and again to these mountains. Appropriate for children aged 9 years and older. Bring lunch to enjoy at Alpine Pond following the hike!

Introductory Geocaching Hike

Sunday • September 22 Skyline Ridge • 2mi 1:30pm to 4:00pm





Join docents Debbie Mytels and Joyce Tang, and an REI Outdoor School Instructor to search for geocaches, or hidden treasures, using GPS units supplied by REI. This fun and interactive outing is great for all ages. You are encouraged to bring small trinkets (inexpensive children's toys, less than 2 inches in length are ideal) to use as trade items for the cache. This activity is an introduction to geocaching and is geared toward the first-time geocacher, though all are welcome. (Note: This activity includes some off-trail hiking; long pants are recommended and closed-toe shoes are required.) Reservations are required and will be accepted on or after September 8.



Sierra Azul Open Space Preserve

Native Tree Expedition

Friday • September 27 Long Ridge • 4.5mi 9:00am to 1:00pm





On this scenic riparian and woodland hike your docents Bill and Marilyn Bauriedel, and Farhana Kazi will guide you in a tree identification exercise. You'll create your own personalized key to several species of native trees. Under the cool canopy along Peters Creek, you'll observe and document in brief phrases, sketches, and photos the characteristic shapes, colors, textures, and patterns of Douglas fir, big leaf maple, alder, madrone, oak, and other tree species. The leisurely hike route includes the Ridge, Peters Creek and Long Ridge Trails.

Stop In and Explore

Saturday and Sunday September 28 and 29 **Daniels Nature Center** 12:00noon to 5:00pm





Please see the description for September 7.

OCTOBER

Explorer Hike: Fall into Fall

Wednesday • October 2 Monte Bello • 4.5mi Meet: Picchetti Ranch 10:30am to 2:30pm





You'll join docents Dennis Smith, Kate Gudmundson, Laura Levin, and Mary Brunkhorst in exploring the changes in the landscape as you welcome fall to your Open Space Preserves. On this leisurelypaced hike on the Waterwheel Creek and Montebello Road Trails you'll observe the often subtle changes to fall colors. In addition to finding several late-blooming flowers, you'll enjoy the spectacular vistas of grasslands, woodlands, and mountains all the way to the ocean. If you wish, bring binoculars for the birds and a camera to record the beauty that surrounds you. Else, simply enjoy the hike! (Note: Participants will carpool to the trailhead.) Reservations are required and will be accepted on or after September 18.

Stop In and Explore

Saturday and Sunday October 5 and 6 **Daniels Nature Center** 12:00pm to 5:00pm





Please see the description for September 7.

Redwood Oxygen

Sunday • October 6 Purisima Creek Redwoods • 5.2mi Meet: Purisima Creek Road entrance 10:30am to 3:15pm



Join docents Bob Segalla and Sam Berry, and please see the activity description for September 8. Reservations are required and will be accepted on or before September 22.



Purisima Creek Open Space Preserve

Earthquake Hike

Sunday • October 6 Los Trancos • 2mi 2:00pm to 4:30pm



Join docents Paul Billig and Joyce Tang, and please see the activity description for September 1. (Note: This popular hike is not suitable for large groups, thank you.)

Signs of Fall

Tuesday • October 8 Pulgas Ridge • 4.25mi 9:30am to 12:30pm



Hike the trails of this Preserve with docents Liz Foreman, Lina Mesa and Lindsay Joye while exploring for signs that fall has arrived, including viewing of dusky-footed wood rat nests, and trees with berries and nuts. You'll travel the Blue Oak and Dick Bishop Trails, and also climb hills, with elevation gain over 600 feet. Then take in the views as you travel along the ridge top on this moderately-paced round trip outing with some uneven terrain.

Scenic Aerobic Hike

Wednesday • October 9 Long Ridge • 5mi 10:00am to 1:00pm



Join docents Huey-Shin Yuan, Mary Brunkhorst, and Fran Keeler, and please see the activity description for September 11.

Health and Wellness Hike

Saturday • October 12 Monte Bello • 4mi 9:30am to 1:00pm





Your health matters! Enjoy the benefits of being out in nature while learning how to improve your health. You'll explore interconnections within the natural world while deepening your own

connection to the environment. Docents Catherine Crawford-Swent and Marie Faust Evitt will use simple mindfulness practices and discuss stress reduction. The first mindfulness exercise will be overlooking a canyon view where the North American and Pacific tectonic plates meet. Join in and take a step toward improving your health and wellbeing.

Ferns & Other Ancient Plants

Saturday • October 12 Monte Bello • 3.5mi 1:30pm to 5:00pm

Join Midpen and other agencies and organizations around

San Francisco Bay to acknowledge Bay Day 2019 -

bayday.org, and have a great BAY DAY!

Saturday, October 5. Explore a District Preserve at the

check out fun regional events and activities offered at

top of a watershed that flows into San Francisco Bay or



Take a walk down into Stevens Creek Canyon, with docents Debbie Mytels and Ping Li who will help you identify various ferns and other plants that evolved before flowers graced the Earth. You'll learn about ferns commonly consumed by humans in different cultures around the world and you'll look for newts while crossing over the creek. Returning by the White Oak Trail, you'll stop to enjoy the snack you have packed, and maybe observe some deer browsing in the meadow.



Monte Bello Open Space Preserve

East of the Sun and West of the Moon

Saturday • October 12 Monte Bello • 5mi 4:00pm to 10:30pm







Few views are as spectacular as a sunset and moon rise from the top of Black Mountain. Join docents Paul Billig, Debbi Brusco, and Katherine Greene, as you witness both rise and set happening just minutes apart. The hike begins with a moderate climb up the Bella Vista, Old Ranch, and Montebello Road Trails where you'll stop to enjoy the dinner you bring. Afterward as you descend, the moonlight will illuminate the distant hills. Bring a pad or plastic to sit on. Red filters for your flashlight will be provided for those who need them. The hike includes a 700-foot elevation gain. Reservations are required and will be accepted on or after September 28.



Windy Hill Open Space Preserve

Stop In and Explore

Saturday and Sunday October 12 and 13 **Daniels Nature Center** 12:00pm to 5:00pm





Please see the description for September 7.

Wonders of Cherry Springs

Sunday • October 13 Sierra Azul • 3mi Meet: See text below 9:00am to 1:45pm







Join docents Greg Azevedo and Emma Finter at a special access area of this Preserve that will traverse mixed evergreen forest and grassland. You'll discuss local history and learn about the pond environment and flora of the area while enjoying views of Santa Clara Valley and the surrounding Preserve. This moderately-paced hike includes a 500-foot elevation gain uphill segment. (Note: Directions will be sent and participants will carpool to the trailhead.) Reservations are required and will be accepted on or after September 29.

Oak Trees and Acorn Maidens

Sunday • October 13 Monte Bello • 4mi 10:00am to 1:00pm

are welcome.



Join docents Ann Reisenauer, Susan Bernhard, and Veronica Chouinard for a fall hike through mixed evergreen forest and riparian habitats. As you hike down the White Oak Trail towards the headwaters of Stevens Creek, you'll learn about the different California oaks, see oak galls, and listen for acorn woodpeckers. You'll also hear the Native American legend of the acorn maidens. Returning on the Stevens Creek Nature Trail, you'll pass reminders that this is also earthquake country. Capable, attentive children

Drop from the Top Ride

Sunday • October 13 Purisima Creek Redwoods • 11mi Meet: North Ridge parking lot 10:00am to 2:00pm







Ride the scenic single-track North Ridge and Whittemore Gulch Trails with docents Dave Kocsis and Patty Lovelace as you descend into the cool redwood forests shading Purisima Creek. You'll continue the loop with an invigorating fire road climb to Skyline Boulevard, observing many facets of life in the redwoods as you go, and complete your ride with a cruise on Skyline Boulevard. This is a high-intermediate, moderately-paced ride with about 1,800 feet of climbing. (Note: a portion of this ride will be on a paved road with traffic.) Reservations are required and will be accepted on or after September 29th.

Hike! Hike! Hike!

Wednesday • October 16 Long Ridge • 9mi 9:30am to 1:30pm



J F

Join docents Wendy Crowder and Paula Maurano for an energetic-paced hike at one of the most beautiful District preserves. You'll start your hike along Peters Creek and then enjoy views of the coast and Pacific Ocean from Hickory Oaks and Achistaca Trails. Bring your lunch/snack for a stop part way through the outing.

Explorer Hike: Natural Wonders

Wednesday • October 16 Windy Hill • 4.5mi 10:30am to 2:30pm





Enjoy searching for autumn-blooming wildflowers and other natural wonders with docents Laura Levin, Dennis Smith, Kate Gudmundson, and Mary Brunkhorst. You'll hike at a leisurely pace with about 300 feet of elevation gain along the Spring Ridge, Meadow, Betsy Crowder, and Eagle Trails. Along the way, you'll view Sausal Pond and follow a portion of lovely Corte Madera Creek.

Who Named the Trees?

Thursday • October 17 Picchetti Ranch • 4mi 9:30am to 12:00pm



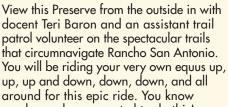
Have you ever wondered about the scientific names of local trees? Join docents Frances Reneau and Gerri Tiernan who will share meanings and stories behind the Greek and Latin terminology and the names of historical botanists. A special feature of this slow-paced discovery walk with frequent stops will be a visit to a small, over-looked grove of California nutmeg (Torreya californica) trees at the turnaround of your out-and-back excursion.

Epic Equus

Thursday • October 17 Rancho San Antonio • 14mi Meet: See text below 9:30am to 3:30pm







you have always wanted to do this! (Note: Directions will be mailed.) Reservations are required and will be accepted on or after October 3.

Literature, Lore, and Life Sciences

Saturday • October 19 Rancho San Antonio • 5mi 9:00am to 12:30pm



Would a rose by any other name smell as sweet? Unpack the diverse symbolic and scientific meanings behind this and other familiar quotes from literature across the centuries and continents on this moderate hike along many of this Preserve's popular trails. Docents Anna Lee and Chris MacIntosh will guide you on an exploration of the ways nature has inspired literature and lore throughout history, and the ways that humans have made sense and meaning of nature. (Note: Arrive early and allow extra

> time to find parking.)



Long Ridge Open Space Preserve

Introductory Geocaching Hike

Saturday • October 19 Los Trancos • 2mi 10:00am to 1:00pm





Join docents Kim Borick and Alisa Stutzbach and an REI Outdoor School Instructor to search for geocaches using GPS units supplied by REI. This interactive outing around is great fun for children and adults. Parents are encouraged to bring small trade items (inexpensive children's trinkets, less than 2" in size) for your child to exchange with treasures found in cache containers. This activity is geared towards the first-time geocacher but all are welcome. Docents will highlight the physical evidence of earthquake geology found along the trail. (Please Note: This activity includes some off-trail hiking; long pants and close-toed shoes are required.) Reservations are required and will be accepted on or after September 28.

Stop In and Explore

Saturday and Sunday October 19 and 20 **Daniels Nature Center** 11:00am to 4:00pm





Please see the description for September 7. (Note: The Nature Center hours change this weekend to open and close an hour earlier.)

Wandering and Writing in Nature

Sunday • October 20 Long Ridge • 4.5mi 1:30pm to 5:00pm



Writers and philosophers across the ages have found inspiration, wisdom, and peace through time spent in nature. Join their ranks on this moderate hike along Peter's Creek and Long Ridge Trails, accompanied by the words and spirits of John Muir, Alice Walker, and Aristotle. Share meanings and philosophies with fellow hikers and docents Anna Lee and Marie Faust Evitt, then discover your own insights during a quiet contemplation break at the Wallace Stegner bench. You are encouraged to bring a journal, a writing implement, and/or your favorite nature quotes to kindle reflection and discussion.

Ohlone Medicine

Saturday • October 26 Long Ridge • 5mi 10:00am to 2:00pm



Learn which plants local Native Americans used to treat a variety of ailments from loose teeth and thinning hair to headaches and chest congestion. Join docents Sarah Schoen and Marie Faust Evitt on this hike exploring the Peters Creek and Long Ridge Trails, with a lunch break overlooking the western slopes of the Santa Cruz Mountains. There will be frequent stops as you begin to appreciate Ohlone cultural practices used before the introduction of modern medicine.

Stop In and Explore

Saturday and Sunday October 26 and 27 **Daniels Nature Center** 11:00am to 4:00pm







Please see the description for September 7.

Umunhum Barlow Explorer

Sunday • October 27 Sierra Azul • 6mi Meet: Jacques Ridge parking lot 7:45am to 1:30pm



Join docents Greg Azevedo and Gordon Ferguson for an uncommon outing around the lower area of Mount Umunhum via Barlow Road and the Woods Trail. This moderately-paced, mostly downhill hike will have many short breaks, wildflowers, and wonderful views. You'll begin your hike at a trailhead along Mt. Umunhum Road near the Bald Mountain parking lot. Several trail sections are steep with varied surfaces. Bring ample drinking water. (Note: Participants will carpool to the trailhead.) Reservations are required and will be accepted on or after October 13.

Autumn Exploration

Sunday • October 27 Russian Ridge • 4mi Meet: Mindego Gateway parking lot 10:00am to 2:00pm

You'll explore the diverse plant communities of this Preserve in the fall, as you enjoy a leisurely-paced hike along the Ancient Oak, Charquin, and Ridge Trails. Learn about local flora and fauna discovered on your route and find out who Charquin (of the above-named trail) was. Expect spectacular views, weather permitting. Appropriate for capable children 10 years or older; the hike has moderate elevation changes. Docents Ann McCarty, Marie Faust Evitt, and Catherine Crawford-Swent will be your guides.

Looking for Clues in Nature

Sunday • October 27 Picchetti Ranch • 2.5mi 1:00pm to 4:00pm



On a leisurely walk along the Zinfandel Trail, docents Debbie Mytels and Farhana Kazi will show you clues that open the door to understanding more about the natural processes in this beautiful preserve. Why are some trees the same distance apart? Why is the air suddenly cooler in a certain location? In addition to exploring the behavior or attributes of water, rocks, and fungi during this hike, you'll also observe clues to human history as you enjoy the many views and vistas through sun and shade.

Galls of Fall

Wednesday • October 30 Monte Bello • 3.5mi 10:00am to 2:00pm





Search for fall galls with docents Kate Gudmundson and Steve Brugler along the White Oak and Stevens Creek Nature Trails. Examine the leaves and stems of oak trees, coyote bush, and other plants for signs of galls on this leisurely-paced hike with approximately 600 feet of elevation gain. Learn about the curious lifecycles of the insects that cause galls and how the galls benefit numerous other insects. Don't know what a gall is? Come discover and be awed!



Skyline Ridge Open Space Preserve

NOVEMBER

Farm to Farm

Friday • November 1 Skyline Ridge • 5mi Meet: Equestrian parking lot 10:00am to 1:30pm







On Skyline Ridge, the chestnuts are falling and the Christmas trees are pruned to perfection. Join docents Judy Sencenbaugh, Marie-Anne Neimat, and Helena Cohen on a moderately-paced out and back hike on the Horseshoe Loop, Tree Farm, and the Chestnut Trails. You'll enjoy a late fall walk through a family owned tree farm, and continue to the chestnut farm to learn how chestnuts are harvested from trees planted over 100 years ago. If you want to experience harvesting your own chestnuts, you can return to the farm after the hike. Reservations are required and will be accepted on or after October 18.

Stop In and Explore

Saturday and Sunday November 1 and 2 **Daniels Nature Center** 11:00am to 4:00pm







Please see the description for September 7.



Purisima Creek Redwoods Open Space Preserve

Introductory Geocaching Hike

Saturday • November 2 Skyline Ridge • 2mi Meet: Russian Ridge 10:00am to 1:30pm







Join docents Sarah Schoen and Joyce Tang, and an REI Outdoor School Instructor to search for geocaches, or hidden treasures, using GPS units supplied by REI. This fun and interactive outing is great for all ages. You are encouraged to bring small trinkets (inexpensive children's toys, less than 2 inches in length are ideal) to use as trade items for the cache. This activity is an introduction to geocaching and is geared toward the first-time geocacher, but all are welcome. (Note: This activity includes some off-trail hiking; long pants are recommended and closed-toe shoes are required.) Reservations are required and will be accepted on or after October 18.

The Wallace Stegner Special

Saturday • November 2 Long Ridge • 5mi 10:00am to 1:00pm





Join docents Susan Bernhard, Ann Reisenauer, and Veronica Chouinard for a moderately-paced hike along the Peters Creek and Long Ridge Trails. You'll see evidence of the interesting human history of this Preserve and stop midway for a snack at the Wallace Stegner Bench to share a few inspiring words about the importance of preserving wild places. The bench marks one of Stegner's favorite overlooks and affords sweeping views of the Santa Cruz Mountains and Pacific Ocean.

Earthquake Hike

Sunday • November 3 Los Trancos • 2mi 2:00pm to 4:30pm



Join docents John Seyfarth and Nina Bell, and please see the activity description for September 1. (Note: This popular hike is not suitable for large groups, thank you.)

Signs of Fall

Tuesday • November 5 Pulgas Ridge • 4.25mi 9:30am to 12:30pm



Join docents Liz Foreman and Lyle Rice, and please see the activity description for October 8.

Hike! Hike! Hike!

Wednesday • November 6 Purisima Creek Redwoods • 10mi Meet: North Ridge parking lot 9:30am to 2:30pm

Join docents Wendy Crowder, Paula Maurano, and Helena Cohen for an energetically-paced hike at this beautiful Preserve. This long distance hike has an elevation loss and gain of 1,200 feet! Your top to bottom adventure and return outing is graced by some of the Peninsula's most beautiful second growth redwoods. You'll descend the Harkins Ridge and Craig Britton Trails, and return up the Whittemore

Explorer Hike: Autumn Amble

Gulch Trail. Get ready for a workout

Wednesday • November 6 La Honda Ćreek • 4mi 10:30am to 2:30pm

with scenery!





Stroll through the grasslands of a working cattle ranch on the Harrington Creek Trail with docents Laura Levin, Dennis Smith, and Mary Brunkhorst. Along the way, you'll pause to enjoy beautiful views, observe flora and fauna, and learn a bit about local area history. Before ascending about 400 feet to retrace your steps, you'll stop for lunch in the lovely riparian area near the creek.

Stop In and Explore

Saturday and Sunday November 9 and 10 **Daniels Nature Center** 11:00am to 4:00pm





Please see the description for September 7.

Animal Architecture

Sunday • November 10 Picchetti Ranch • 3mi 9:30am to 12:30pm



Ordinarily, nests, burrows and many kinds of animal-made structures are not considered architecture. However, these structures are carefully constructed designs for specific purposes. Some have inspired human designs and construction methods. You'll discover master builders of the woodlands, and learn why the "architects" are successful; you'll also appreciate the importance of a healthy environment that provides life-sustaining food and materials. Docents Helena Cohen and Frances Reneau will lead this leisurely-paced nature walk following the Orchard Loop Trail to the Zinfandel Trail and back again.

Skyline Explorers

Monday • November 11 Skyline Ridge • 4.5mi 10:00am to 1:00pm



Put on your explorer hat for this adventure, and kindle your curiosity to find revealing clues about animals that live in this Preserve. What are the sources of food available to the animals? How do the critters live as a community? Your docents Farhana Kazi, and Bill and Marilyn Bauriedel will lead you on a discovery route that includes an interactive game, and travels Lambert, Ipiwa, and Sunny Jim Trails with visits to Horseshoe Lake and Alpine Pond too. Capable children 7 years and older are welcome on this hike.

Scenic Aerobic Hike

Wednesday • November 13 Skyline Ridge • 5mi 10:00am to 1:00pm



Join docents Huey-Shin Yuan, Mary Brunkhorst, and Fran Keeler, and please see the activity description for September 11.



Picchetti Ranch Open Space Preserve

Look Ma, No Reins

Thursday • November 14 Sierra Azul • 19mi Meet: See text below 9:00am to 5:00pm





from a trail patrol volunteer and partake of the hues of late autumn and stunning views on a ride along the Woods, Limekiln, Priest Rock, and Kennedy Trails. Please do make sure you have reins, and hope for no rains! This will be a long ride and your horse needs to be in good shape.

Join docent Teri Baron with assistance

(Note: Directions will be mailed.) Reservations are required and will be accepted on or after October 31.

Outdoor Activities Fall 2019



La Honda Creek Open Space Preserve by Shailesh Sahasrabuddhe



Fremont Older Open Space Preserve

Stop In and Explore

Saturday and Sunday November 16 and 17 **Daniels Nature Center** 11:00am to 4:00pm







Please see the description for September 7.

NOTE: This is the last weekend of the season that the Nature Center will be open. The facility will re-open in April 2020 - see you then!

Search for the Everlasting

Sunday • November 17 Picchetti Ranch • 5mi 10:30am to 3:00pm





Join docents Bob Segalla and Greg Azevedo to share the enjoyment of this Preserve so close to home and take the opportunity to decide if a certain plant smells like maple syrup - many people think it does! A lovely view awaits you along the Orchard Loop and Zinfandel Trails as does the sound of Stevens Creek. Capable children are welcome on this moderately-paced hike. A visit to the Picchetti Winery for wine tasting is optional (on your own) at the hike's end.

Ohlone Wildland Wisdom

Sunday • November 17 Skyline Ridge • 1.2mi 1:00pm to 4:00pm



Explore how native people who lived in this area for thousands of years took care of the land before the arrival of Europeans. Join docents Marie Faust Evitt, Kim Borick, and Catherine Crawford-Swent for a leisurelypaced hike and fun activities along the beautiful Horseshoe Lake Trail. Discover how the Ohlone people used strategies like controlled burns and regular pruning to nurture plants and ensure abundant food and materials for homes, baskets and medicine. Engaged children who can comfortably hike more than 1.0 mile are welcome.

Transitions: Exploring Life Cycles

Wednesday • November 20 El Corte de Madera Creek • 5.5mi 9:30am to 2:00pm

Explore transitions in nature's life cycles with docents Catherine Crawford-Swent and Marie Faust Evitt. Hiking through the forest you'll encounter ferns, wildflowers, Douglas fir, and redwood trees along Sierra Morena, Oljon, Steam Donkey, and Methuselah Trails. You'll discover how new plants form, identify plant strategies for survival, and how mature plants evolve and change. You'll explore the profound impact that the history of this preserve had on area plant life. Perhaps you'll also discover corollaries with transitions in your own life.

Explorer Hike: Annual Turkey Trot

Wednesday • November 20 Rancho San Antonio • 5mi 10:30am to 2:30pm

It's that time of year again to join docents on a moderately-paced hike to search for wild turkeys. Docents Dennis Smith, Kate Gudmundson, Laura Levin, and Mary Brunkhorst will guide you to use your eyes and ears to locate turkeys that will NOT be on anyone's table for dinner. Past Turkey Trots have found from zero to dozens of turkeys. You'll climb several hundred feet to a lunch stop with a wonderful viewpoint, exerting yourself to offset any holiday overindulgences. (Note: Arrive early and allow extra time to find parking.)

Autumn Pleasures

Friday • November 22 Long Ridge • 4.5mi 10:00am to 1:00pm

Poet John Keats called autumn in England "the season of mists and mellow fruitfulness" - the same is true in California. Ripe berries and acorns attract animals, and bright yellow maple leaves brighten the forest. If it's clear, there'll be views of the Pacific Ocean from the Stegner Bench. This will be a moderately-paced hike with frequent stops guided by docents Susan Bernhard and Maureen Draper along the Peter's Creek and Long Ridge Trails. You'll hear too how other poets describe and revel in autumn. Engaged and capable children are welcome.

Fremont Older History Ride

Saturday • November 23 Fremont Older • 11mi 9:45am to 12:15pm

Learn the history of this Preserve on an intermediate mountain bike ride (with a 2,000-foot elevation gain) led by docent Linda Wegner with assistance from District volunteer Glenn Wegner. Riders must have experience with single-track trails, fire roads, and climbing hills. The ride

leaves promptly. Bring ample drinking water and power snacks. (Note: Arrive early to find parking; additional

parking may be available on Prospect Road).



Rancho San Antonio Open Space Preserve

Throw off that Turkey Torpor

Friday • November 29 Picchetti Ranch • 4.5mi 10:00am to 1:30pm

The weather is cooling and the rainy season is here. Join docents Martin Manley and Linda Smith for a moderately-paced hike and discover a variety of plant communities and their adaptations to unique environments. If weather allows, you'll take a lunch break at picnic tables down by Stevens Creek. Following the hike, you can opt for wine tasting on your own at Picchetti Winery. (Note: This hike will go ahead in light or moderate rain it can be a wonderful time to see this preserve if you have good raingear.)

